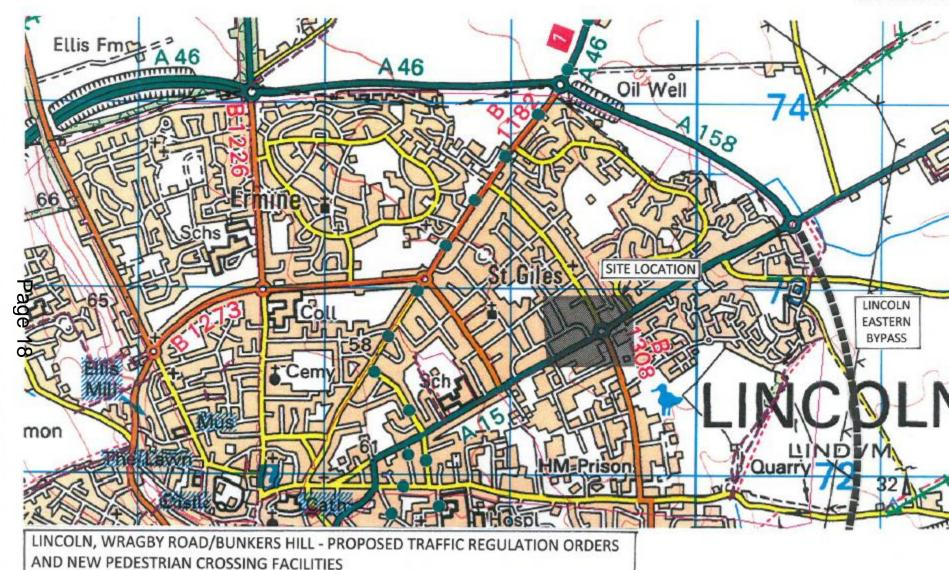
Planning and Regulation Committee – 5TH February 2018

LINCOLN, WRAGBY RD/BUNKERS HILL
PROPOSED TRAFFIC REGULATION ORDERS
AND NEW PEDESTRIAN CROSSING
FACILITIES

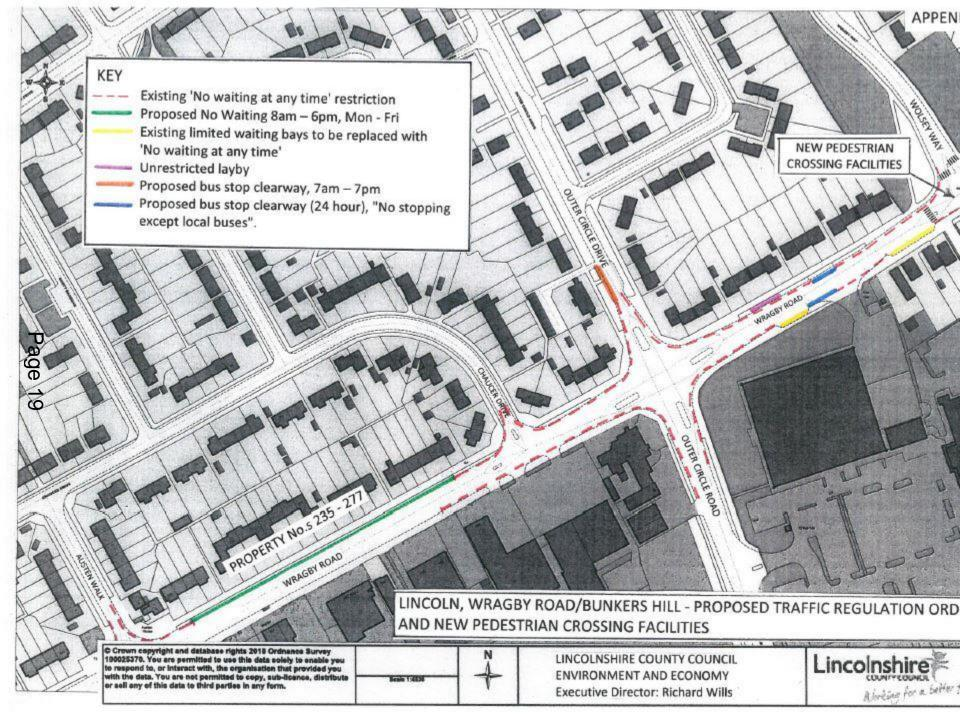


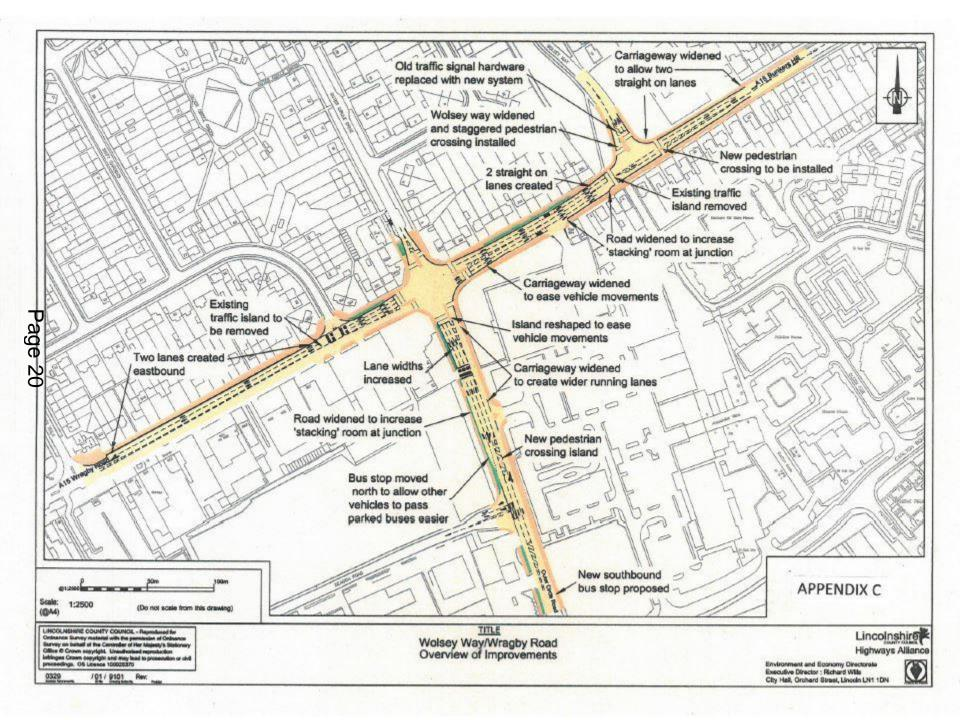
© Crown copyright and database rights 2018 Ordnance Survey 100025370. You are permitted to use this data solely to enable you to respond to, or intract with, the organisation that provided you with the data. You are not permitted to copy, sub-licence, distribute or sell any of this data to third parties in any form.

each 1:4884

LINCOLNSHIRE COUNTY COUNCIL ENVIRONMENT AND ECONOMY Executive Director: Richard Wills







VIEW WESTWARDS APPROACHING JUNCTION FROM BUNKERS HILL



VIEW EASTWARDS ON WRAGBY ROAD SHOWING EXISTING NEARSIDE LANE OCCUPIED BY PARKED VEHICLES



VIEW OF PINCH POINT ON EASTBOUND APPROACH



VIEW OF EXISTING PEDESTRIAN REFUGE TO BE REMOVED

